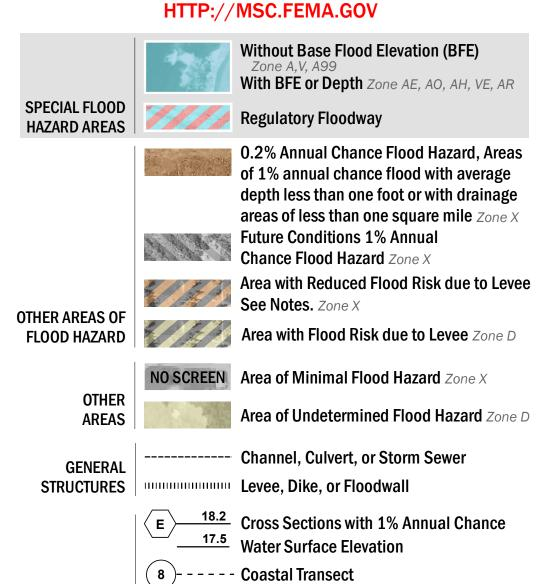


## FLOOD HAZARD INFORMATION

SEE FIS REPORT FOR DETAILED LEGEND AND INDEX MAP FOR FIRM PANEL LAYOUT THE INFORMATION DEPICTED ON THIS MAP AND SUPPORTING DOCUMENTATION ARE ALSO AVAILABLE IN DIGITAL FORMAT AT



— -- Coastal Transect Baseline

— - Profile Baseline

Hydrographic Feature

**Jurisdiction Boundary** 

**Base Flood Elevation Line (BFE)** 

Limit of Study

OTHER

**FEATURES** 

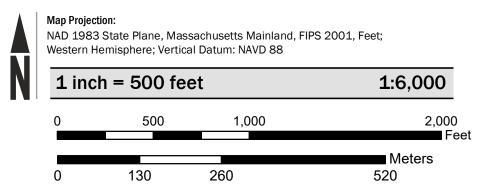
For information and questions about this Flood Insurance Rate Map (FIRM), available products associated with this FIRM, including historic versions, the current map date for each FIRM panel, how to order products, or the National Flood Insurance Program (NFIP) in general, please call the FEMA Map Information eXchange at 1-877-FEMA-MAP (1-877-336-2627) or visit the FEMA Flood Map Service Center website at http://msc.fema.gov. Available products may include previously issued Letters of Map Change, a Flood Insurance Study Report, and/or digital versions of

Communities annexing land on adjacent FIRM panels must obtain a current copy of the adjacent panel as well as the current FIRM Index. These may be ordered directly from the Flood Map Service Center at the number listed above.

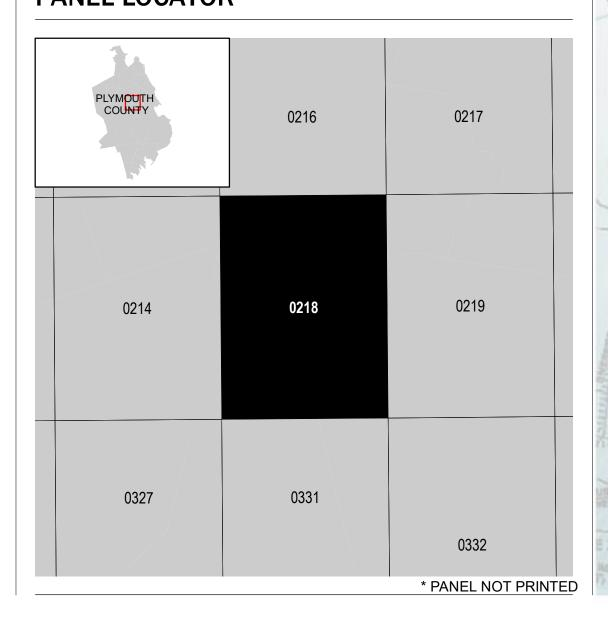
this map. Many of these products can be ordered or obtained directly from the website.

For community and countywide map dates refer to the Flood Insurance Study report for this jurisdiction. To determine if flood insurance is available in this community, contact your Insurance agent or call the National Flood Insurance Program at 1-800-638-6620.

Base map information shown on the FIRM uses 2013 and 2014 imagery provided by the U.S. Geological Survey and 2016 transportation data provided by the U.S. Census Bureau, with all other vector data unchanged from the



## **PANEL LOCATOR**



PLYMOUTH COUNTY, MASSACHUSETTS

(ALL JURISDICTIONS)

FLOOD INSURANCE RATE MAP

PANEL 218 OF 650

National Flood Insurance Program

**FEMA** 



Panel Contains:			
COMMUNITY	NUMBER	PANEL	SUFFIX
HALIFAX, TOWN OF	250265	0218	K
KINGSTON, TOWN OF	250270	0218	K
PEMBROKE, TOWN OF	250277	0218	K
PLYMPTON, TOWN OF	250279	0218	K

**PRELIMINARY** 04/18/2018

> **VERSION NUMBER** 2.3.3.5 **MAP NUMBER** 25023C0218K **MAP REVISED**